Biedrība «Cēsu rajona lauku partnerība» Jāņa Poruka iela 8, Cēsis, Cēsu novads, LV-4101 Reģ. Nr. 4008104938



Mob.tālr.: 26100933, 29467509 e-pasts: cesis@partneriba.lv www.partneriba.lv

Local cooperation for joint marketing of the tourism in the Gauja National Park

28.09.2017, LÄÄNEMAA LAG REGION







EIROPAS SAVIENĪBA EIROPA INVESTĒ LAUKU APVIDOS Eiropas Lauksaimniecības fonds Iauku attīstībai



"Atbalsta Zemkopības ministrija un Lauku atbalsta dienests"

Promotion video

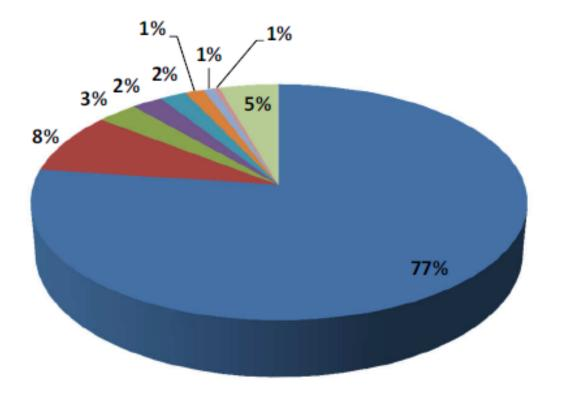
• <u>http://www.entergauja.com/en/</u>

Since 2010 the tourism export in Latvia has been growing: the average expenditure of foreign tourists per overnight has reached 68 euros



Latvian tourism export market share

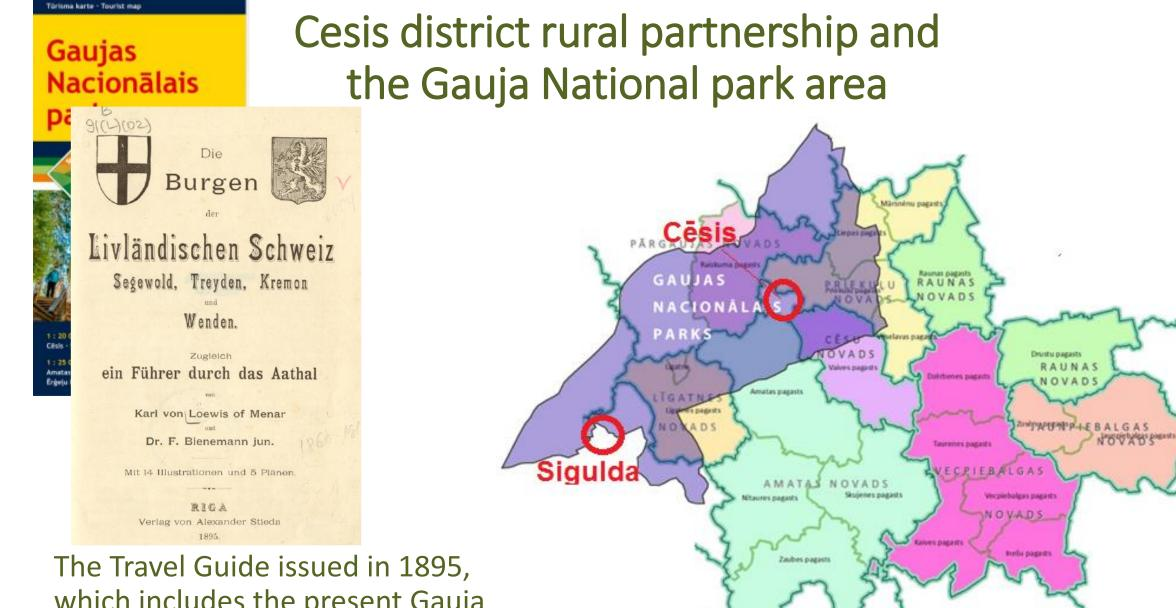
2012 (Guest-nights, CSP, 2013)



- Rīga
- Jūrmala
- Gaujas NP
- Liepāja, Nīcas novads
- Ventspils, Ventspils novads
- Daugavpils, Daugavpils un Krāslavas novads
- Engures, Rojas novads
- Vidzemes jūrmala (Saulkrastu, Carnikavas, Salacgrīvas un Limbažu novads) novads
 Pārējie

Cesis district rural partnership area





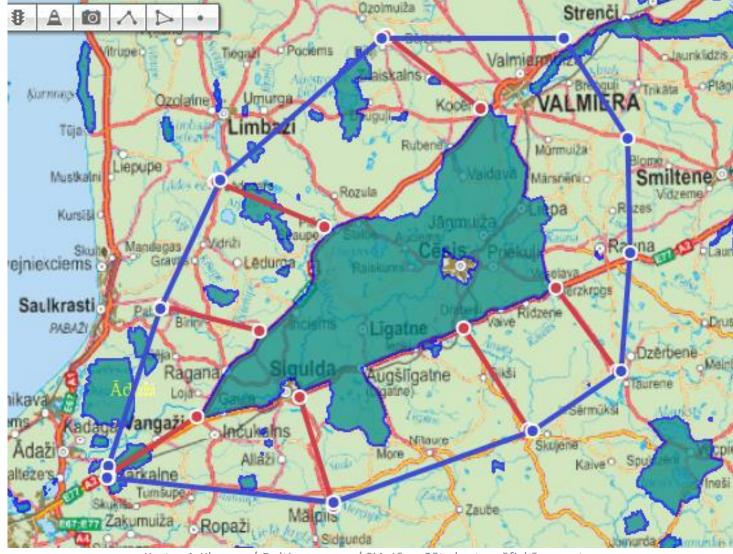
which includes the present Gauja NP territory

The Gauja National park's territory strong potencial for joint tourism offer (encompasses 11 municipalities and 4 towns)



The Gauja National park's area and the tourism cluster region

In 2012, 6 municipalities along with 50 entrepreneurs, the Gauja National park administration and **Vidzeme University** founded the Gauja National park tourism cluster



Karte: A.Klepers / Balticmaps.eu / SiA Jāņa Sēta kartogrāfiskā pamatne

The aim of the cluster – to develop the territory of the Gauja National Park into a first-choice tourism destination outside Riga



www.entergauja.com

The operation scope of the cluster is tourism with a focus on <u>activities and</u> <u>recreation in the wild</u> <u>nature</u>

and historical environment.




The Gauja National Park Tourism Cluster initiatives are focused on <u>five strategic</u> directions:

- to form and strengthen a Gauja NP **tourism brand**;
- to consolidate the Gauja NP as a single and competitive tourist destination;
- to enhance the quality of the tourism services of the destination;
- to introduce **new solutions** for energy efficiency, information and communication technologies and eco-innovation;
- to preserve biodiversity, cultural heritage and landscape values of the Gauja NP, while contributing to the socio-economic development and quality of life of the region.

The new brand of the Gauja National Park's tourism







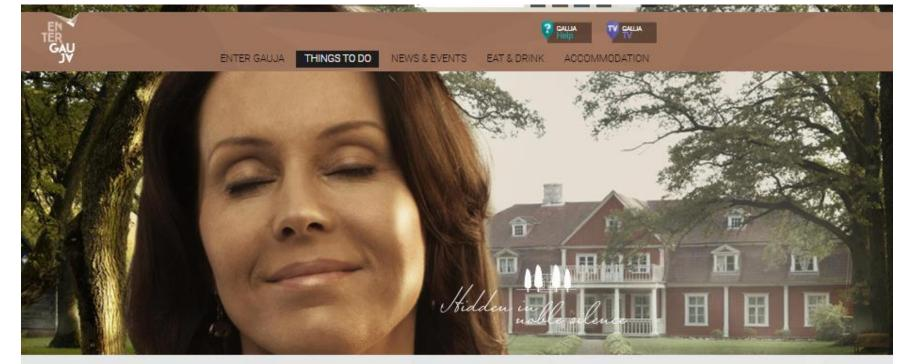
The story necklace



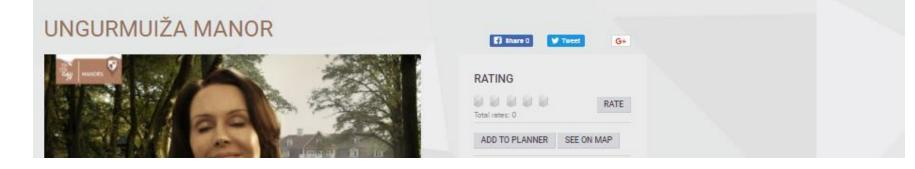
Participation in the international fairs



A new brand for joint offer of manors and palaces -"Hidden in Noble Silence"



Home / Things to do / Enter Manors



30 new routs for walkers, cyclists and car drivers

LEFT BANK OF GAUJA

RĀMKALNI - SIGULDA - LĪGATNE - CĒSIS - VESELAVA - VALMIERA



SERVICE

Description The route (between the left bank of the River Gauja and road A2) crosses the whole Gauja National Park in the direction from southwest to northeast. It covers the most excellent nature monuments, best views, and most scenic spots. To diversify, the route includes also the most significant culture and history monuments, which are often closely related to the nature. For example, Ligatne is not only a village of the paper mill, but also a place where people have made artificial caves in sandstone outcrops, and where interesting and protected habitats are found. The Castle of Livonian Order in Sigulda is a man-made object, while its construction materials -- boulders --



A.

have been "brought" by a glacier from Scandinavia.

Route Leisure Park "Rāmkalni" - Sigulda - Līgatne - Skalupes - Zvārte Rock -Āraiši - Veselava - Ozolkalns - Cēsis - Liepa - Valmiera - Valmiermuiža.

Distance - 150 km

Duration 2-3 days.

Road navement

The section Ligatne-Zvärte Rock-Kärli (up to road P20) is a gravel road. The rest of the route runs on asphalt.



Starting point 24.65910, 57.12462 Leisure Park "Rämkalni".

Destination 25.43228, 57.55605 Valmiermuiža.

Worth knowing!

Following long rainy periods, the gravel road can be of poor quality at some places. Prior to the trip, check the working hours of museums and other sites. Visit to the local Tourism Information Centres is recommended (for information and local maps). The activity is at one's own risk. Emergency services 112

SIGHTSEEING OBJECTS

💱 1 | Leisure Park "Rāmkalni" 24.65910, 57.12462

2 | Sigulda New Castle

3 | Castle of Livonian Order in Sigulda 24.84896, 57.16681

4 | Mound Paradizes (Gleznotājkalns) 24.86578, 57.17513 One of the most scenic places in Sigulda, which has been painted (reference to its name as Gleznotājkalns means the Hill of Painters in Latvian) and photo-shoot since long ago!

5 | Vējupīte Ravine 24.87634, 57.17115 The wooden stairs on its steep slopes lead from Mound Paradizes along the banks of the River Vejupite to Krauklu Ravine, Krauklu Cave. Satezele Hillfort, and Petera Cave.

0 6 | Vienkoču Park

7 | Ligatne Tourism Information Centre 225.03968, 57.23348

8 | Ligatne Village

9 | Līgatne Paper Mill

10 | River Ligatne (Ligate)

The most rapid tributary of the River Gauja, which forms an explicit valley beneath the road A2 Riga-Veclaicene with 45-60 m high banks with a lot of sandstone outcrops. A path leading from Anfabrika Cliff to 23 | Āraiši Lake Fortress Lustüzis is a great place to watch the autumn migration of salmon-like

11 | Lustūzis or Alu Rock 25.0411, 57.23341 Very scenic sandstone outcrop on the right bank of the River Ligatne, in the centre of town Ligatne; on the other bank there is a viewing platform for better visibility of the outcrop.

12 | Mound Remdenkalns 25.04315, 57.24285

2 13 | Ligatne Ferry Crossing 25.04528, 57.25441

14 Jumpravu Rock 25.02872, 57.24986

...jpg-large ^

🗟 enter gauja neckle....png \land

27 | Leisure park & camping "Ozolkalns" 25.22259.

beautiful banks of the River Amata.

circumference is close to 2 m.

25 | Āraiši Windmill

26 | Veselava Manor

57.29462

Q 24 | Zviedru Pine 25.27167, 57.25016

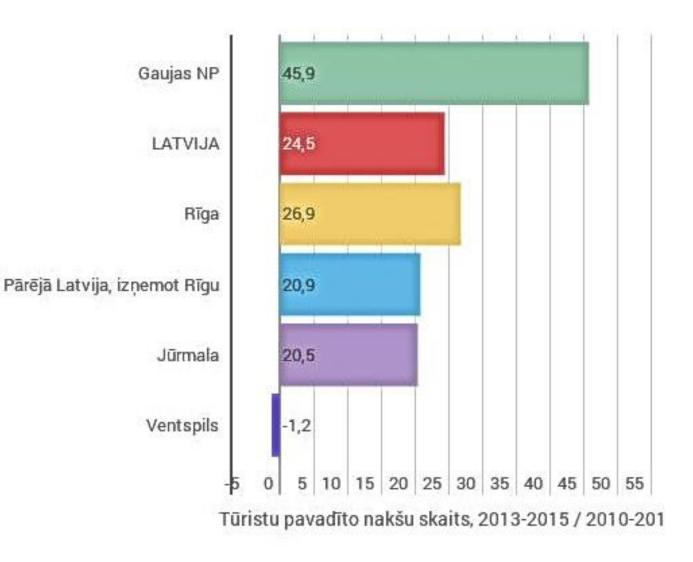
Located 250 m north of Āraiši Windmill on the roadside. Its



i | Sigulda Municipality Tourism Information Centre

A II E | Leisure Park "Rämkalni", "Vitinkalni", Inčukalns rural territory

The growth of tourist destinations according to the total number of rareja nights spent there



Opportunities to be used:

- Incorporating the digital single market (an on-line booking system)
- Establishing a strong cluster office for sales and marketing activities
- Encouraging **further cooperation** between local tourism companies

A cluster is a business of cooperation and trust



www.entergauja.lv



Mob.tālr.: 26100933, 29467509 e-pasts: cesis@partneriba.lv www.partneriba.lv

Biedrība «Cēsu rajona lauku partnerība» Jāņa Poruka iela 8, Cēsis, Cēsu novads, LV-4101 Reģ. Nr. 4008104938

Welcome!

Rudite Vasile, Department of Development and Planning,

Pargauja Municipality, LATVIA,

P. +371-29464946,

E-mail: rudite.vasile@pargaujasnovads.lv