Biedrība «Cēsu rajona lauku partnerība» Jāṇa Poruka iela 8, Cēsis, Cēsu novads, LV-4101 Reg. Nr. 4008104938

Mob.tālr.: 26100933, 29467509 e-pasts: cesis@partneriba.lv

www.partneriba.lv

Cesis district rural partnership Partner for Your Projects!

Cēsu

rajona lauku partnerība

Lithuania, 2.-6.martch, 2020









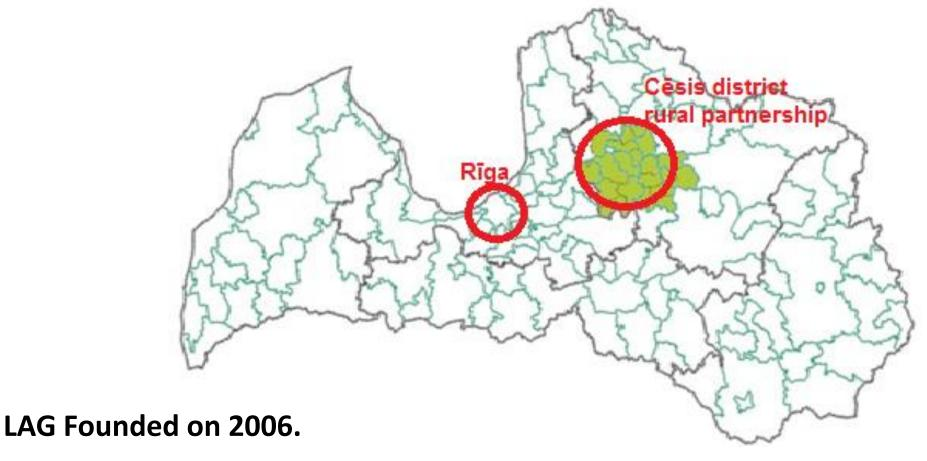




Anda Andrušaite

anda.andrusaite@inbox.lv

LAG - Cesis district rural partnership



The LAG working on development of the territory and supports 8 municipality and local community initiatives.

At the northeastern part of Latvia, 90km from the capital – Riga.





Gauja National park area and LAGs



Protected areas in LAG Cesis territory



Gauja National park



Protected Landscape Area – Vecpiebalga














The Gauja National park is territory with strong potencial for sustainable tourism





Gauja National park – basic facts

The Gauja National park was named after River and it is the first and oldest Latvian National park.

The river valley is the heart of the park.

Established 1973

Area (11 municipalities, 8 - LAG Cesis) 91745 ha

Length of the Gauja valley/ National park 93,5 km

Width of the Gauja valley 0.8 - 2.5 km

Max. depth of the Gaujas valley 85 m

Tourist trails - more than 100 km

Tourist information centers

Water tourist camp sites

Cultural, Historical and Natural Haritage


Many tourism places and entreprenours with a focus on activities and recreation in the nature.








River Gauja / Gauja National park



Infrastructure of LAG territory/Gauja NP



Cultural and Historical haritage of Gauja NP/LAG Cesis









Expectacions

- Improvement and development of partnership (LAG and NCA)
- Lot of contacts and good ideas
- Hopefuly organising of study tour in LAG Cesis /Gauja National park area



THANK YOU!

anda.andrusaite@inbox.lv cesis@partneriba.lv www.parneriba.lv







