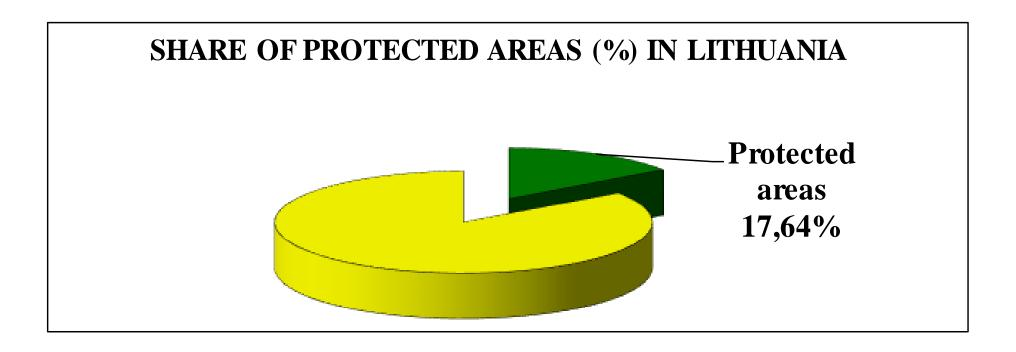


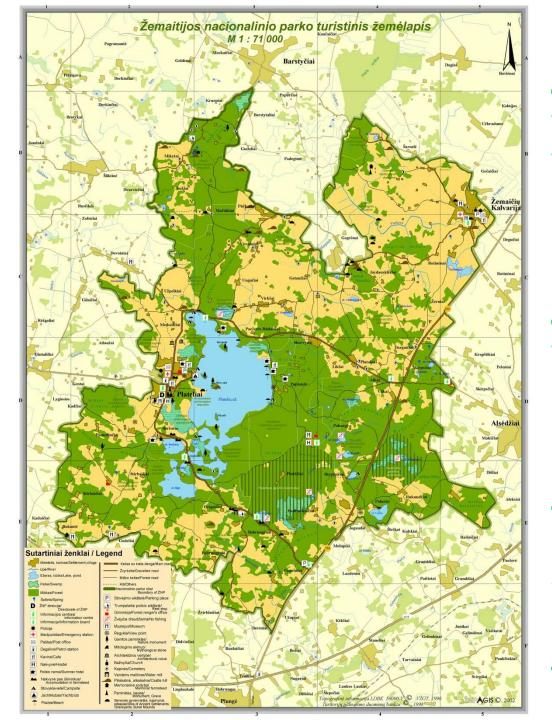


System of Protected Areas in Lithuania

- consists of 3 natural and 2 cultural **state strict reserves**, 5 **national** and 30 **regional parks**, and 261 **state reserves**. Municipality boards have established over one hundred of **municipal reserves**. The system of protected areas of Lithuania that also includes protected objects of the landscape and covers about 10 thous. km².







Žemaitija National Park was established in 1991 with the aim of preserving, managing and sustainably developing the areas of Žemaitija in northwestern Lithuania, that are most valued for their natural and cultural qualities.

Total area - 21 720 ha.

V Category by IUCN (International Union for the Conservation of Nature).







INTERNATIONAL IMPORTANCE

- Natura 2000 Network: Birds Directive (Hazel Grouse, Corncrake, Whooper Swan), Habitats Directive.
- ❖ EDEN Network: awarded as European Tourist Destination of Excellence in Intangible Heritage, 2008 (EDEN project backed by the European Commission promotes sustainable tourism development models across the European Union).
- Charter Area for Sustainable Tourism in Protected Areas (EUROPARC Federation).





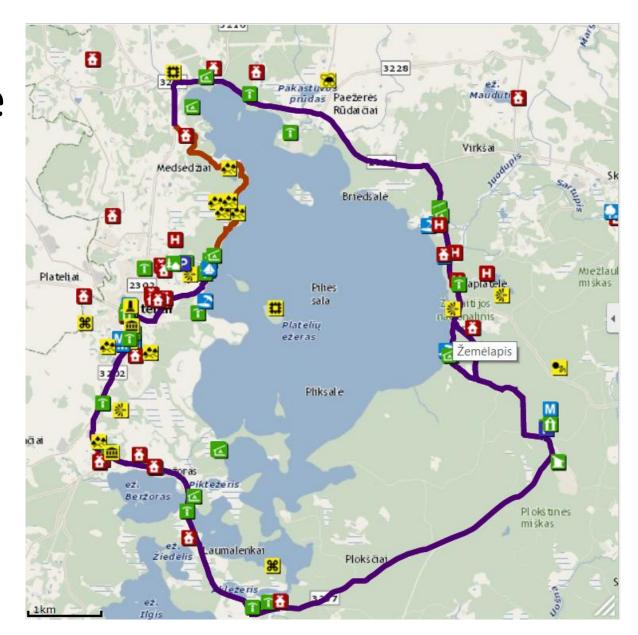




NATIONAL PARK ADVENTURES – bicycle road around Plateliai Lake

24 km long, 14 km from Plunge trail and/or Bus station

The road is covered with asphalt, eastern part of bicycle road is a bit hilly, mostly in the forest. You can discover typical natural forest habitats and natural lake. In part of road you can see elements f traditional architecture, objects of intangible heritage. Part of road is adopted for people with disabilities.




Beginning of Babrungas River

Coordinates: 56° 0' 29.04", 21° 50' 51.73" (WGS)

Short description:

The place where begins the biggest river in Zemaitija National park – Babrungas river.



Plokstine Strict Nature Reserve

Coordinates (infostand and rest place): 56° 0′ 57.12″, 21°

52' 48.33" (WGS)

Short description:

Plokštinė reserve is aimed to preserve standard complex of Plokštinė woods and marsh with ecosystems typical for this region, rare species of plants, mushrooms and animals, natural streams of Juodupis and Uošna and unique geomorphological structure of Plokščiai thermosinkhole.





Cold War Museum

Coordinates: 56° 1′ 49.22″, 21° 54′ 22.18″ (WGS)

Short description:

Cold War Museum is located in the former Soviet Union's complex of ballistic missile silo launch. Since 1963 up to 1978, there had been deployed four medium- range ballistic missiles SS-4, armed with 2- megaton power thermonuclear warheads. These missiles, together with the nearby terrestrial platforms of analogue missile launching, had created a common Soviet nuclear

all the Europe.






Plokstine beach

Coordinates: 56° 1′ 49.22″, 21° 54′ 22.18″ (WGS)

Short description:

The place where you can just relax and enjoy. Also, you can see great colorfull view to the Plateliai Lake, try tasty water

from St. Jono spring, and smelt forest smell



ZEMAITIJOS

Paplatele walking trail

Coordinates (start point): 56° 2′ 48.7″, 21° 53′ 8.88″ (WGS) **Short description:**

The trail has way finding signs, and there is a National Park Information Board at the starting point. The trail is built with several types of paving: natural (0.6 km), hard packed soil (1.3 km) and asphalt (0.4 km).

Exclusiveness of Trail Experience: landscape, sculptures, woodland key habitat, Sultekis pond.







Pakastuva pound and bird watching platform

Coordinates: 56° 4′ 15.31″, 21° 51′ 23.45″ (WGS)

Short description:

The place where you can discover bird species and understand forming of marches.





Mound of Užpelkiai

Coordinates: 56° 4′ 16.43″, 21° 49′ 24.5″ (WGS)

Short description:

Mounds of Užpelkiai. The trip point, where you can understand part of culture heritage, about history of Samogitia





Garden of Litvak

Coordinates: 56° 3' 41.14", 21° 49' 16.08" (WGS)

Short description:

Garden with iron apple trees, with represent living areas of

Litvak in Lithuania. This garden told as story about Litvak

history in Lithuania and all around the world



Plateliai Viewing Platform

Coordinates: 56° 2' 49.3", 21° 49' 41.98" (WGS)

Short description:

This viewing platform overlooks Lake Plateliai panoramic view together with Pliksalės, Pilies, Veršių islands, Šventorkalnis peninsula and Plokštinė forests. Place adopted for people with disabilities (stand in Brile and







Plateliai Visitor Centre

Coordinates: 56° 2′ 32.43″, 21° 48′ 54.7″ (WGS)

Short description:

After arriving at Plateliai, notice the dark brown wooden house with a sloping Samogitian roof in the center of the town. Do not be fooled by the outside of the hundred-year old building — inside it is the national park's visitor center with a modern exhibition, which includes touch screens, sound effects, natural games and descriptions of various routes and points of interest. Partly adopted for people

with disabilities



Expositions of Žemaitija National Park and Shrove Tuesday

Coordinates: 56° 2′ 17.65″, 21° 48′ 51.7″ (WGS)

Short description:

New, attractive, interesting, modern expositions, new experience and the spirit of Samogitia.

Manor of Plateliai has opened its doors to visitors. In the former estate Stable is founded Shrove Tuesday Museum, in the Barn — a modern historical-ethnographic, nature exposition, exhibition hall. A colorful exhibition of nature offers access to interactive wildlife of Park. Ethnographic exhibition highlights the ancient Plateliai — crafts, entertainments, courtiers and ordinary people's lives. Visiting the Shrove Tuesday Museum at any time of year one can feel like in a whirl of Samogitian winter games. We invite you to visit.









One of our main tasks - to carry out ethnic and cultural heritage







Saint John celebration - Joninės (Rasos).

